

Approval Details:

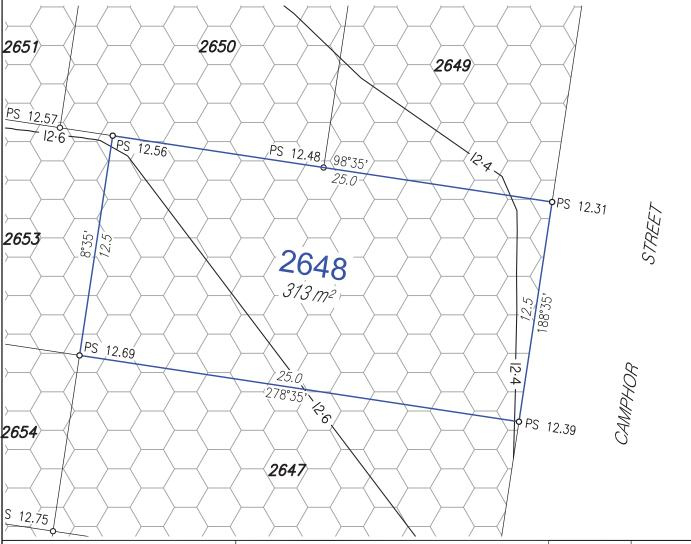
RAL - approval pending OPW - approval pending

· Areas and Dimensions are subject to survey plan

• Proposed contours, Fill & Final surface level information is as specified on Design information prepared by Calibre

Consulting Engineers. (File: Design tin.12daz received on 7/06/2022); These may differ from constructed values, which will not be

- deemed to be inaccurate for any variance up to +/- 0.5m. · Levels shown are referenced to the Australian Height Datum
- This plan was prepared to satisfy Section 11 of the Land Sales Act 1984.
- Builders should not build off the design levels shown; a site survey is required.
- These notes are an integral part of this plan.



Disclosure Plan

For Proposed Lot 2648 Harmony - Release 26 Currently Described as Part of Lot 5 on SP304859 Locality: Palmview Local Gov: S.C.R.C.

(to be shown on **SP333894**)



OCOPYRIGHT PROTECTS THIS PLAN

Unauthorised reproduction or amendment not permitted. Please contact the author.

RPS Australia East Pty Ltd ACN 140 292 762 ABN 44 140 292 762

1 Innovation Parkway, Birtinya, Qld, 4575 PO BOX 6149, Meridan Plains, Qld, 4551

T 07 5436 7888 **F** 07 5493 6630

W rpsgroup.com

Drawn: MDB Date: 10/06/2022

Dwg No: 107461-165.dwg

Cadastral Surveyor:..

(Authorised Delegate)

Rev:

8 10 metres SCALE 1:200 IS APPLICABLE ONLY

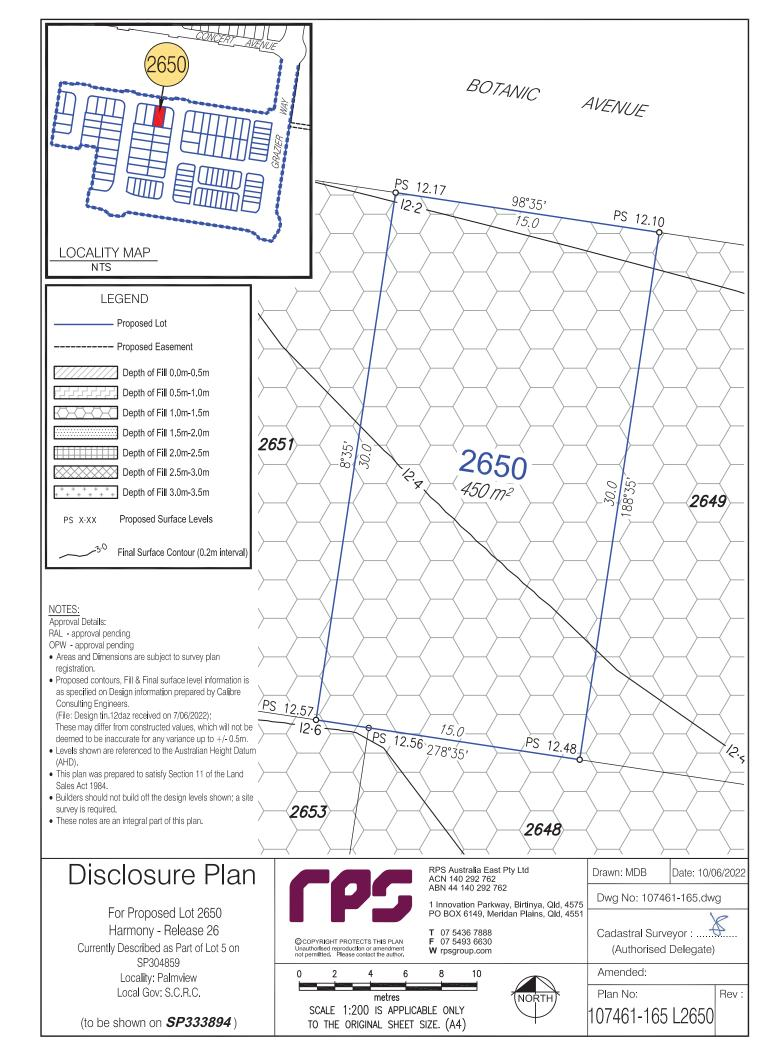
TO THE ORIGINAL SHEET SIZE. (A4)



Amended:

Plan No:

107461-165 L2648





LEGEND

 Proposed Lot -- Proposed Easement

BOTANIC AVENUE

98°35,

8.5

12.4

76°05' P5 \2.28



25.5

PS 12.409

2652 188°35' 384 m2 0 30.

2651

PS 12.23

PS X·XX

Proposed Surface Levels

Depth of Fill 0.0m-0.5m Depth of Fill 0.5m-1.0m Depth of Fill 1.0m-1.5m

Depth of Fill 1.5m-2.0m Depth of Fill 2.0m-2.5m

Depth of Fill 2.5m-3.0m

Depth of Fill 3.0m-3.5m

Final Surface Contour (0.2m interval)

Approval Details:

RAL - approval pending

OPW - approval pending

- Areas and Dimensions are subject to survey plan • Proposed contours, Fill & Final surface level information is
- as specified on Design information prepared by Calibre Consulting Engineers.

(File: Design tin. 12daz received on 7/06/2022);

These may differ from constructed values, which will not be deemed to be inaccurate for any variance up to +/- 0.5m.

- Levels shown are referenced to the Australian Height Datum (AHD).
- This plan was prepared to satisfy Section 11 of the Land Sales Act 1984.
- Builders should not build off the design levels shown; a site survey is required.
- These notes are an integral part of this plan.

PS 12.38 9 13.0 12.57 278°35' 2653

Disclosure Plan

For Proposed Lot 2652 Harmony - Release 26 Currently Described as Part of Lot 5 on SP304859

Locality: Palmview Local Gov: S.C.R.C.

(to be shown on **SP333894**)



©COPYRIGHT PROTECTS THIS PLAN

Unauthorised reproduction or amendment not permitted. Please contact the author.

RPS Australia East Pty Ltd ACN 140 292 762 ABN 44 140 292 762

1 Innovation Parkway, Birtinya, Qld, 4575 PO BOX 6149, Meridan Plains, Qld, 4551

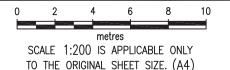
T 07 5436 7888 **F** 07 5493 6630 W rpsgroup.com

Dwg No: 107461-165.dwg

Cadastral Surveyor:.... (Authorised Delegate)

Date: 10/06/2022

Rev:

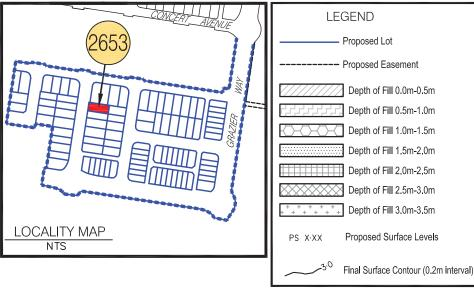


Amended:

Drawn: MDB

Plan No:

107461-165 L2652



Approval Details:

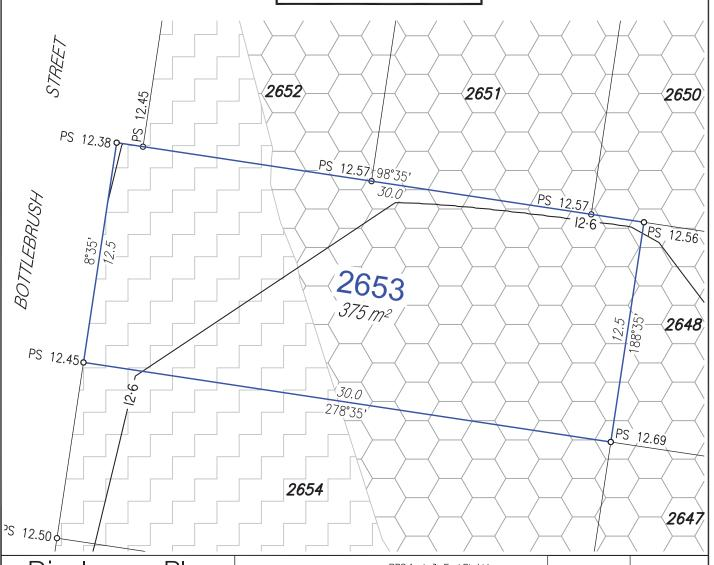
RAL - approval pending OPW - approval pending

Areas and Dimensions are subject to survey plan
registration.

Proposed contours, Fill & Final surface level information is as spedfied on Design information prepared by Calibre Consulting Engineers.

(File: Design tin.12daz received on 7/06/2022); These may differ from constructed values, which will not be deemed to be inaccurate for any variance up to +/- 0.5m.

- Levels shown are referenced to the Australian Height Datum (AHD).
- This plan was prepared to satisfy Section 11 of the Land Sales Act 1984.
- Builders should not build off the design levels shown; a site survey is required.
- These notes are an integral part of this plan.



Disclosure Plan

For Proposed Lot 2653
Harmony - Release 26
Currently Described as Part of Lot 5 on
\$P304859
Locality: Palmview

(to be shown on **SP333894**)

Local Gov: S.C.R.C.



OCOPYRIGHT PROTECTS THIS PLAN

Unauthorised reproduction or amendment not permitted. Please contact the author.

metres

RPS Australia East Pty Ltd ACN 140 292 762 ABN 44 140 292 762

1 Innovation Parkway, Birtinya, Qld, 4575 PO BOX 6149, Meridan Plains, Qld, 4551

T 07 5436 7888 **F** 07 5493 6630

F 07 5493 6630 **W** rpsgroup.com

10 INORT

Drawn: MDB Date: 10/06/2022

Dwg No: 107461-165.dwg

Cadastral Surveyor : ...
(Authorised Delega:

(Authorised Delegate)

Amended:

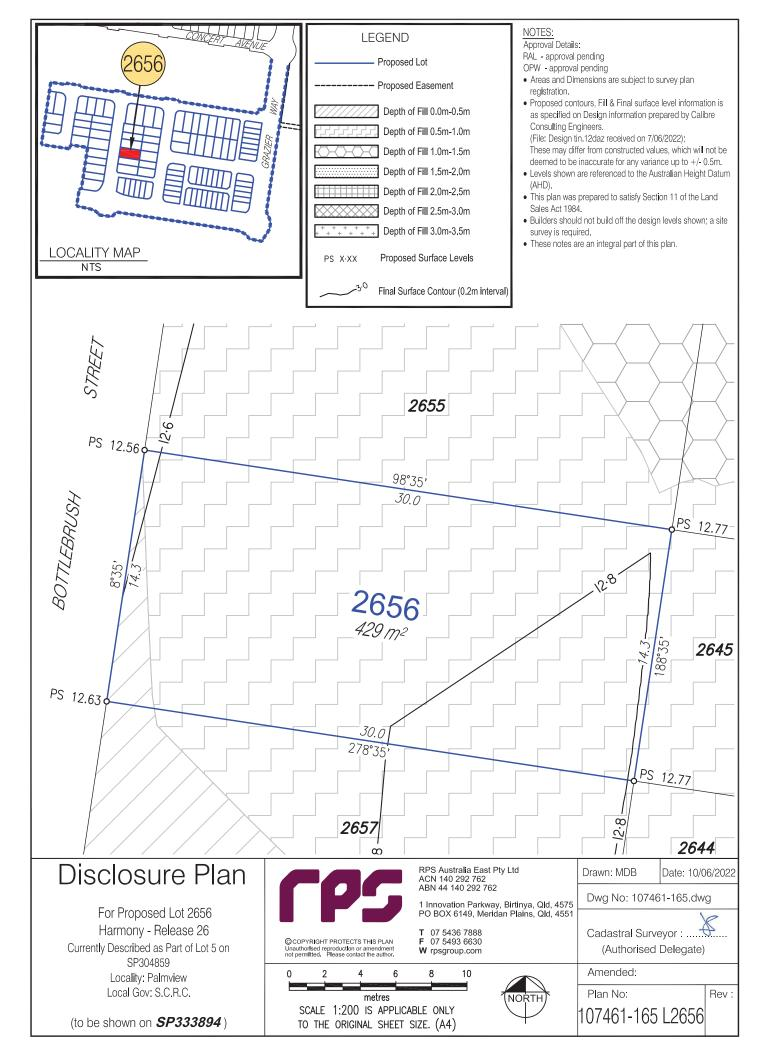
Plan No:

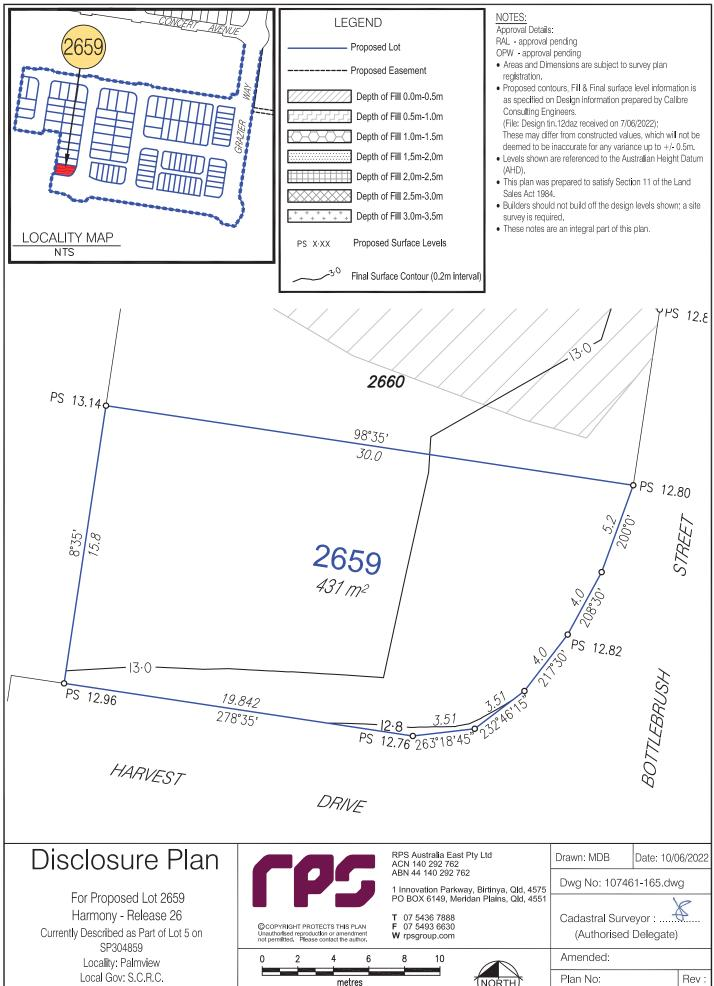
\F0

Rev:

SCALE 1:200 IS APPLICABLE ONLY
TO THE ORIGINAL SHEET SIZE. (A4)

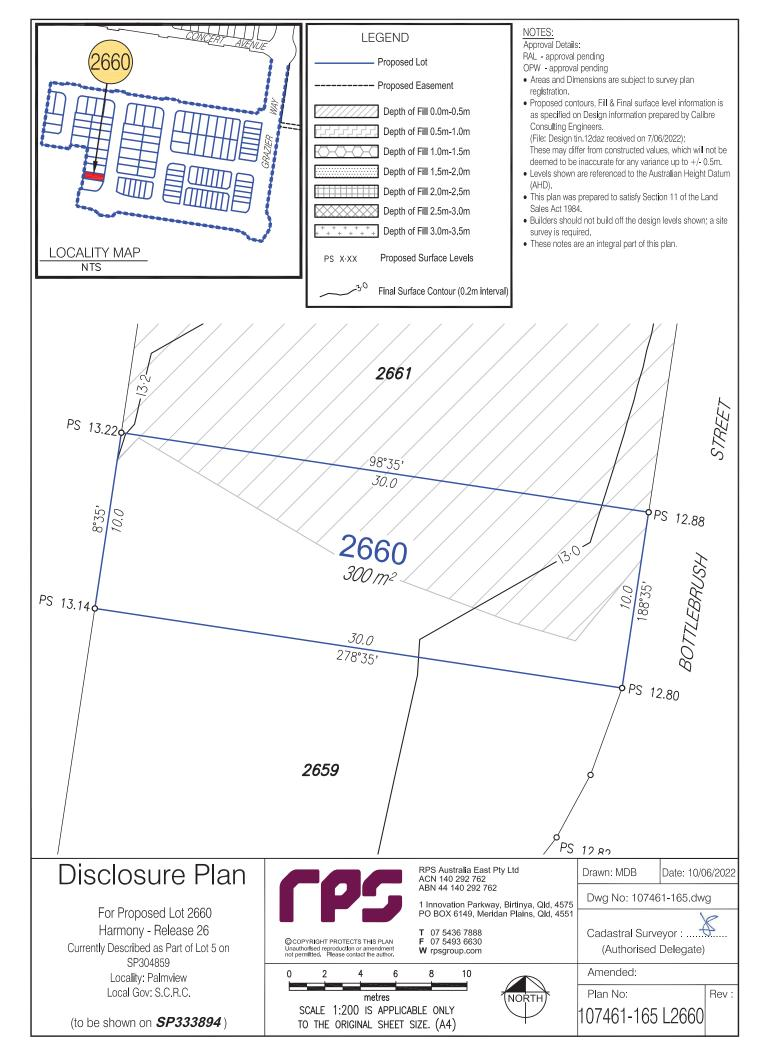
107461-165 L2653

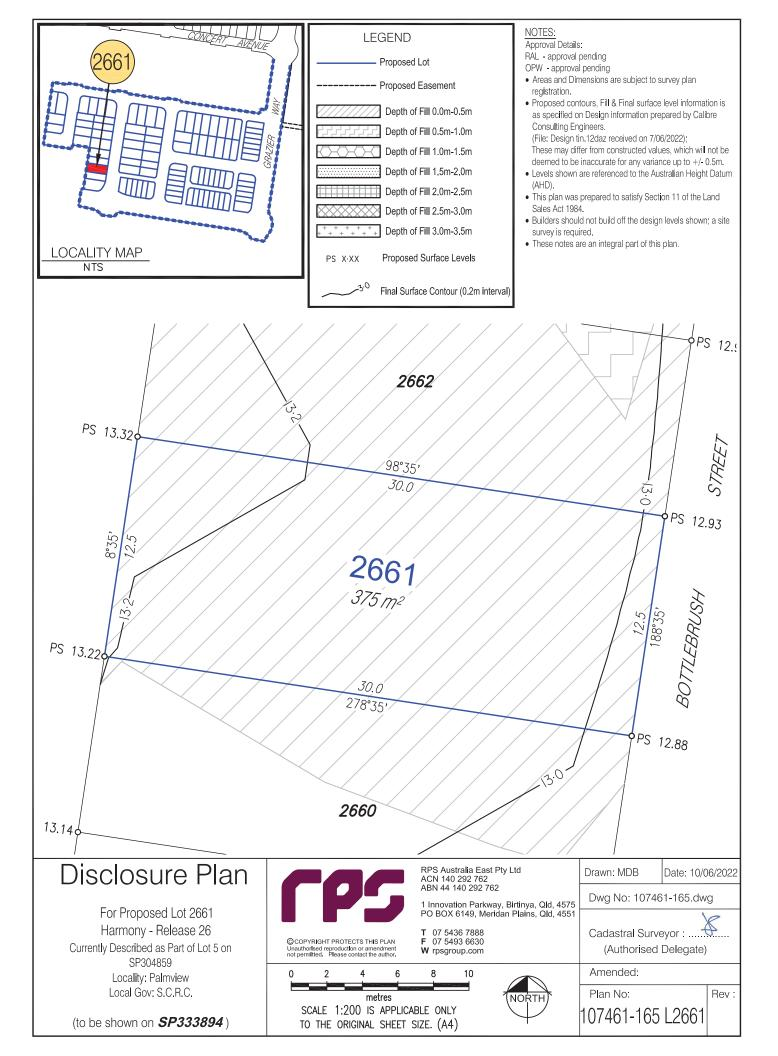


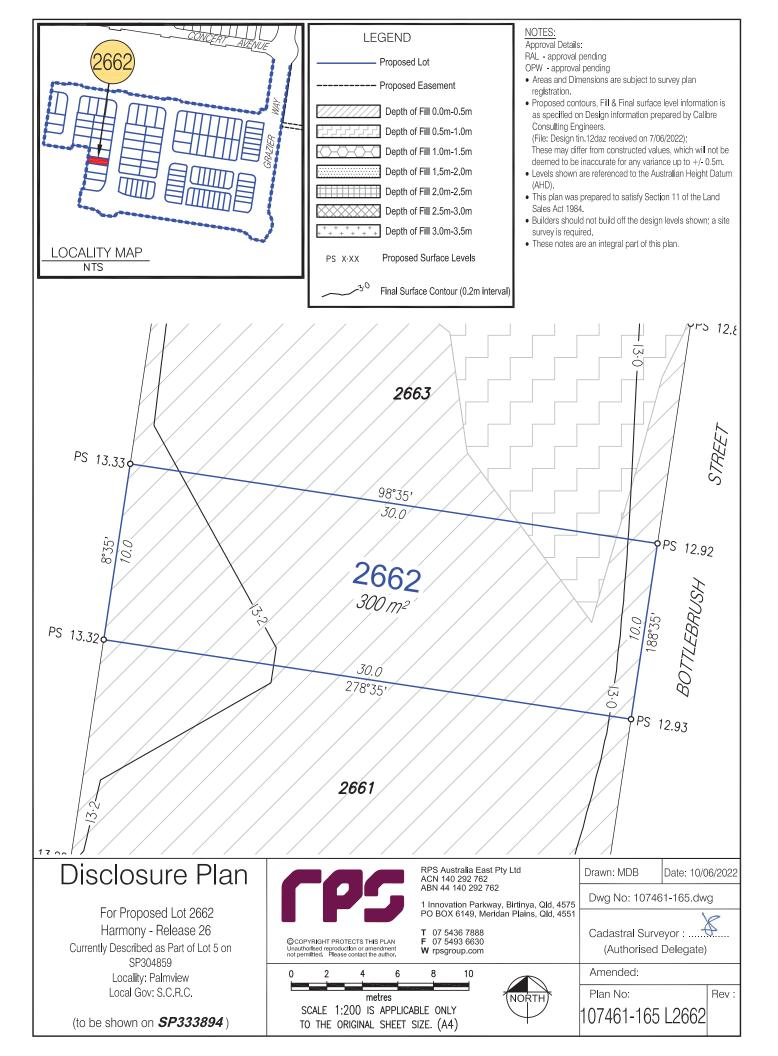


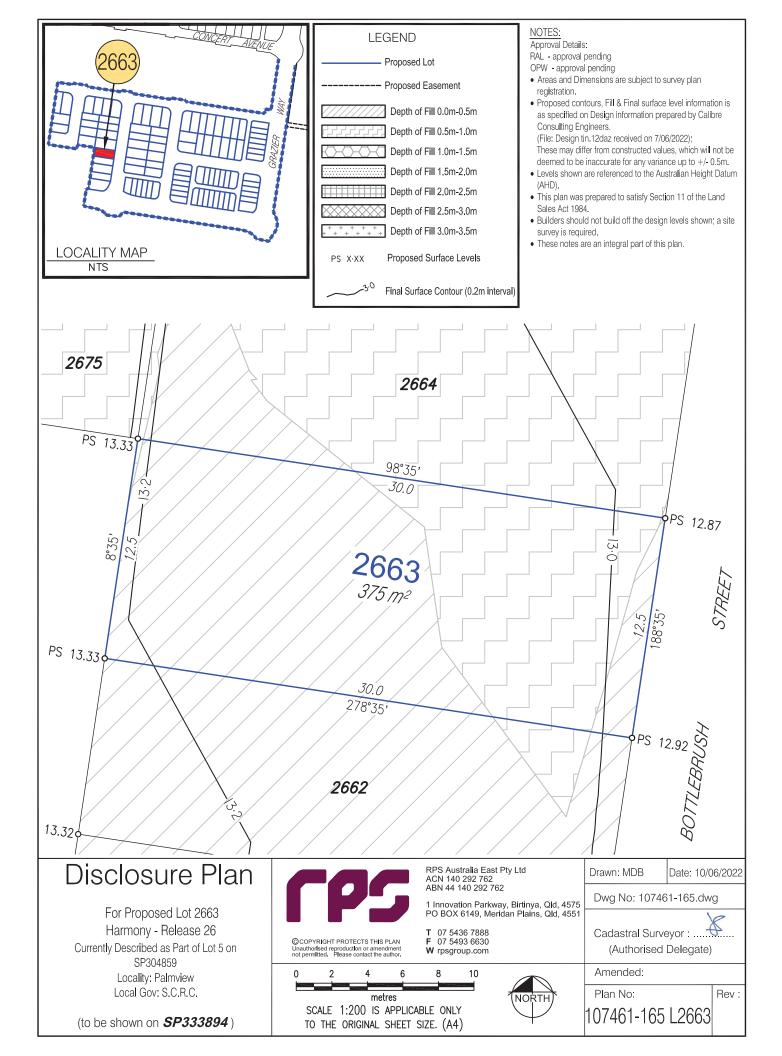
(to be shown on **SP333894**)

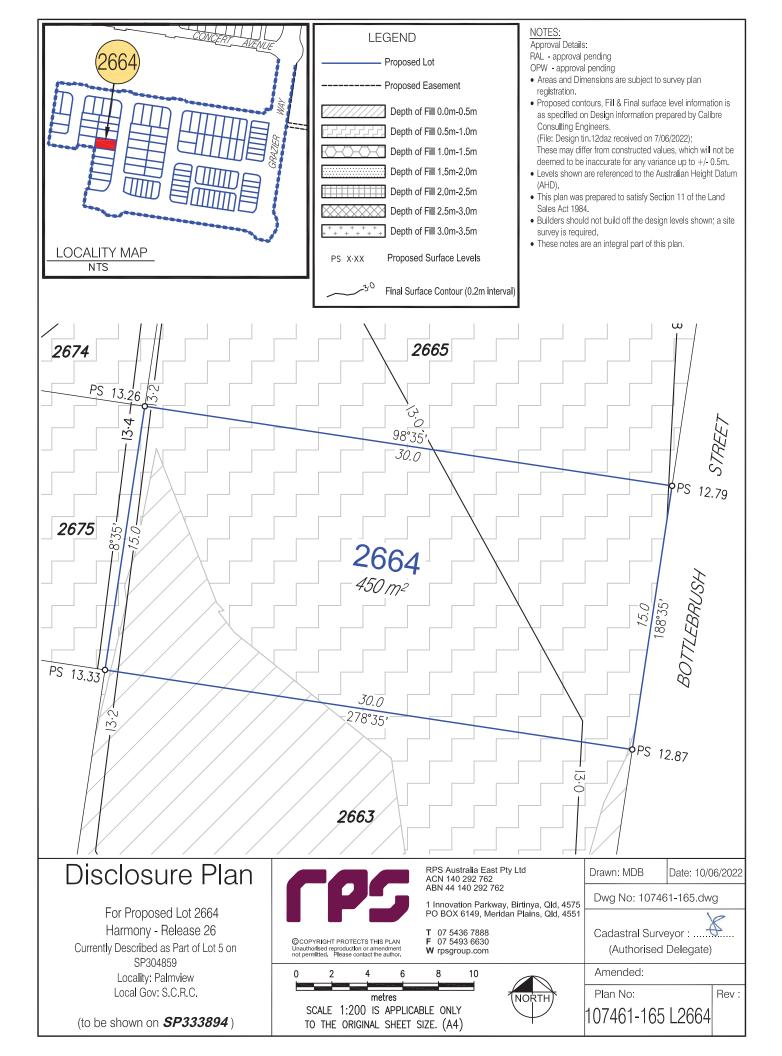
SCALE 1:200 IS APPLICABLE ONLY TO THE ORIGINAL SHEET SIZE. (A4)

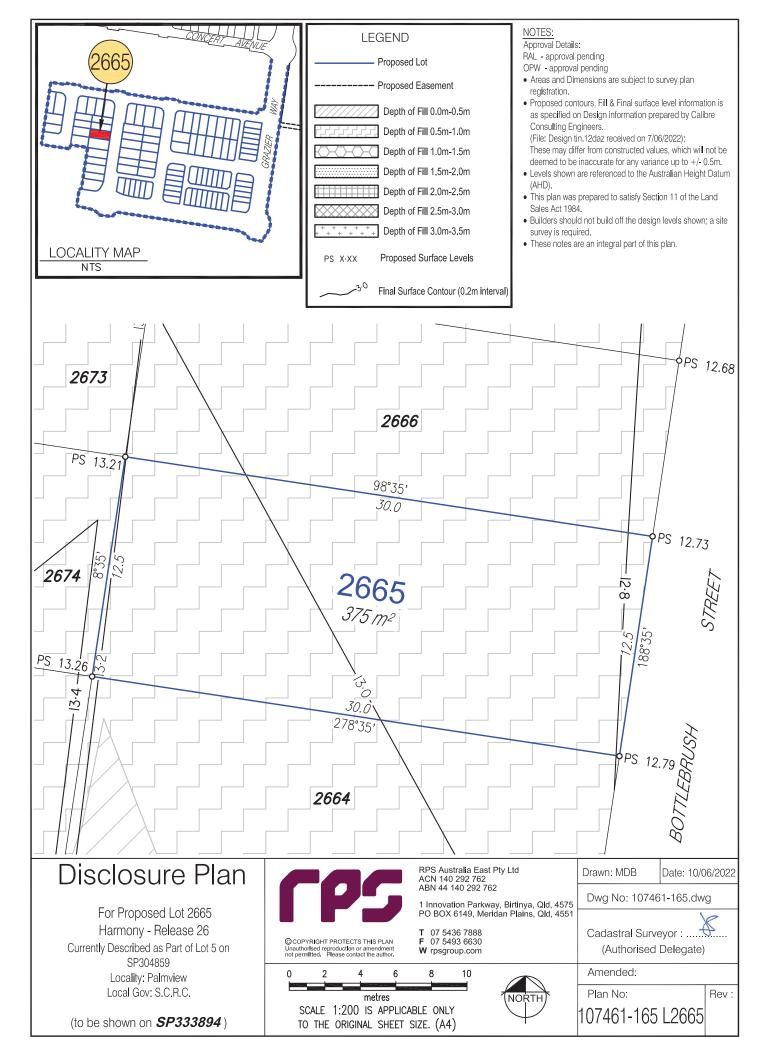


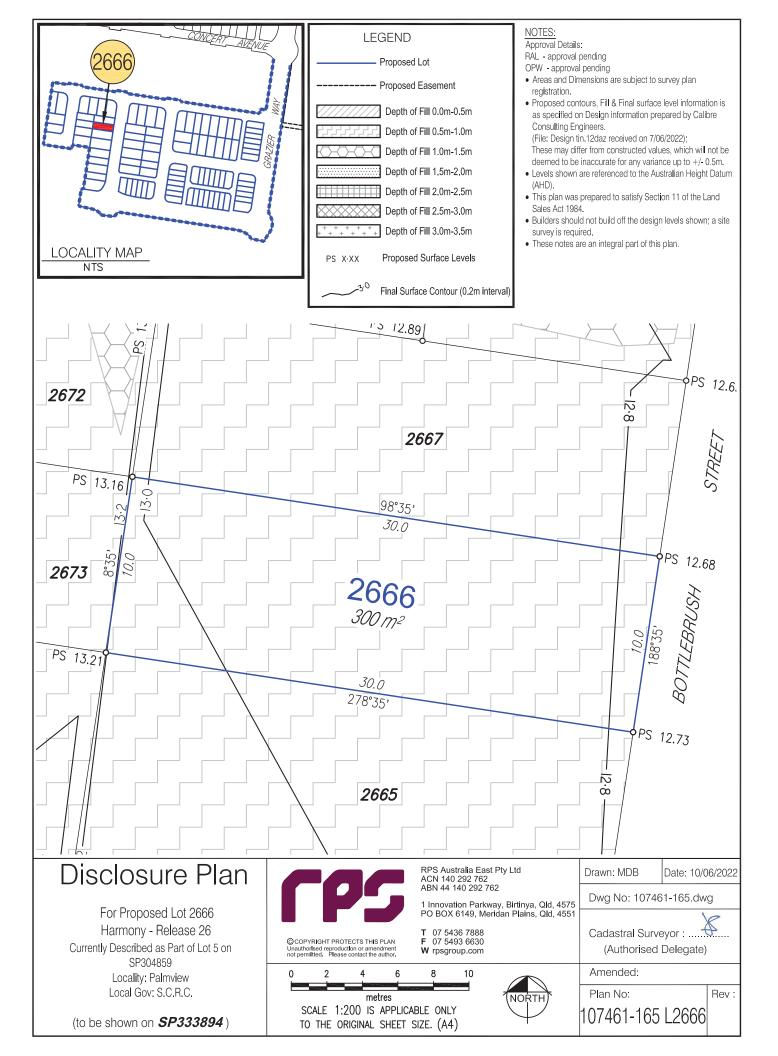


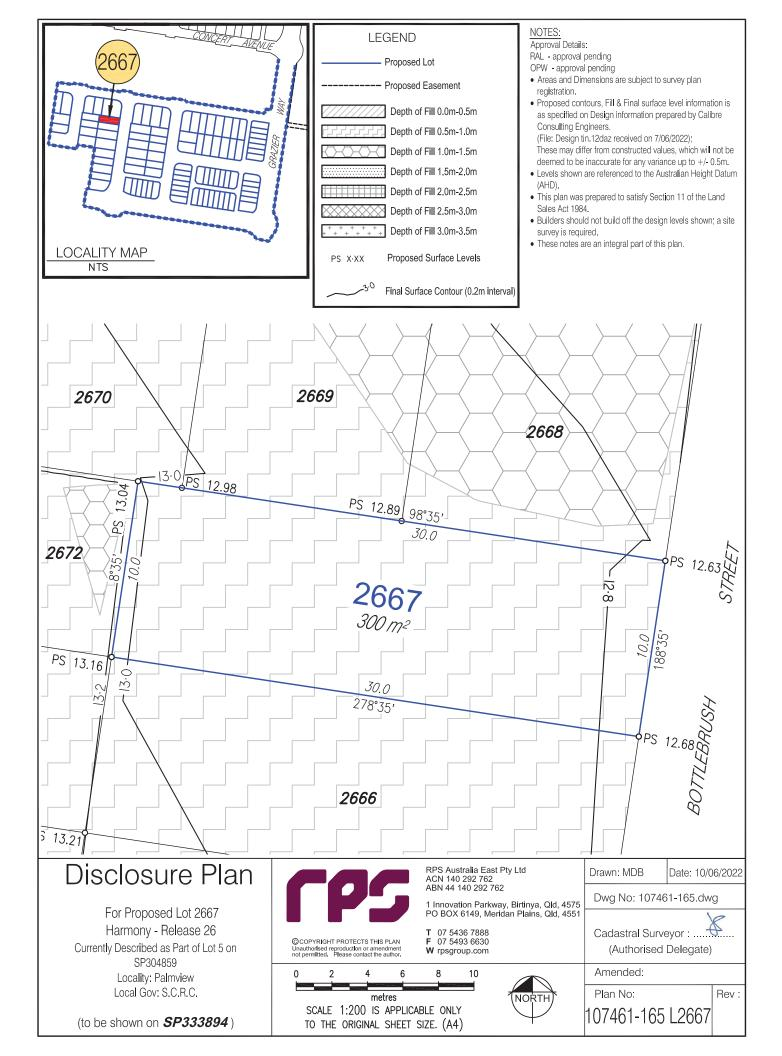


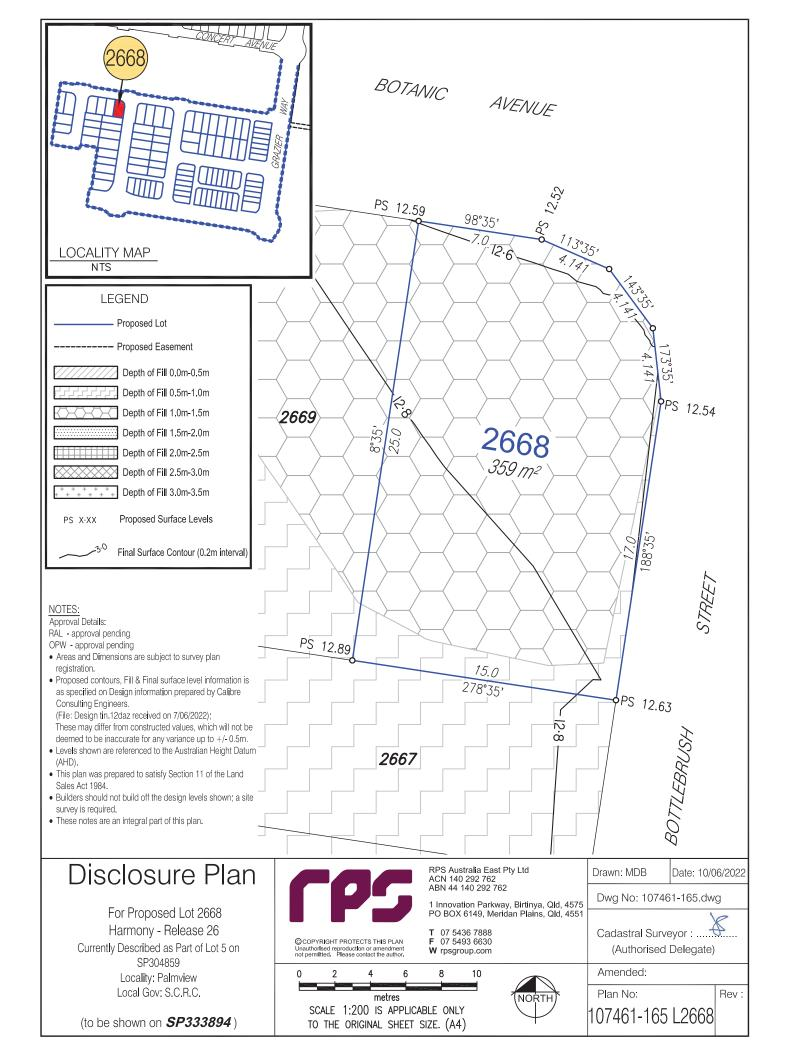


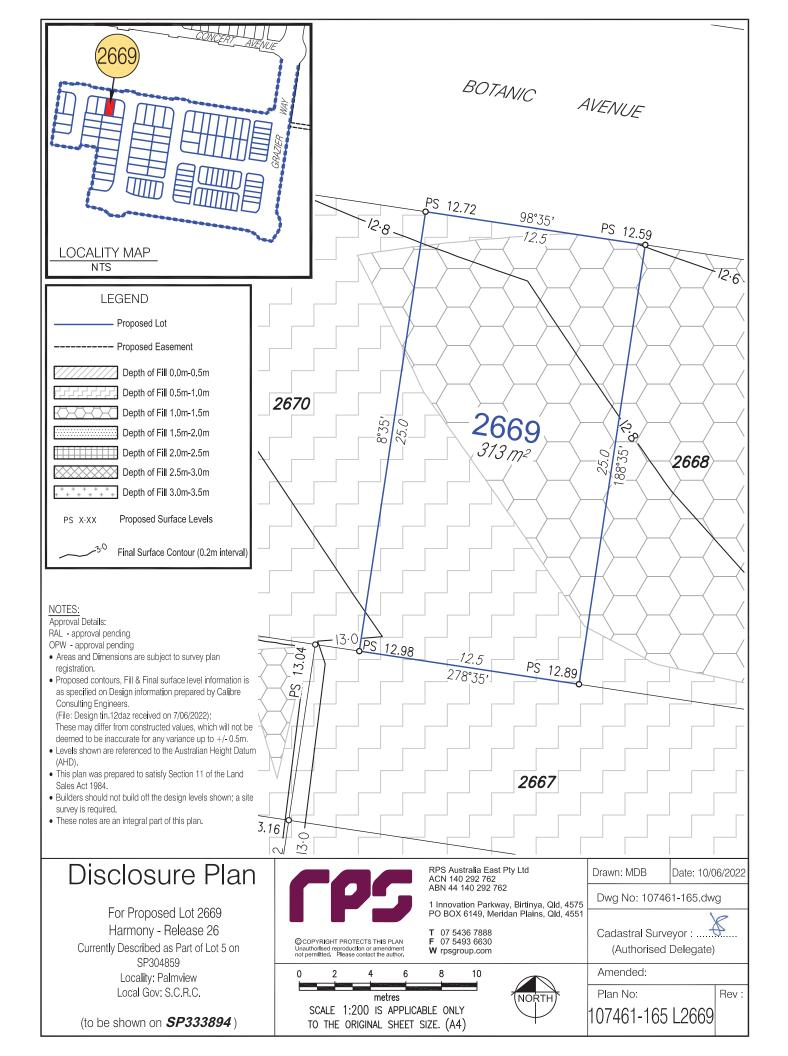


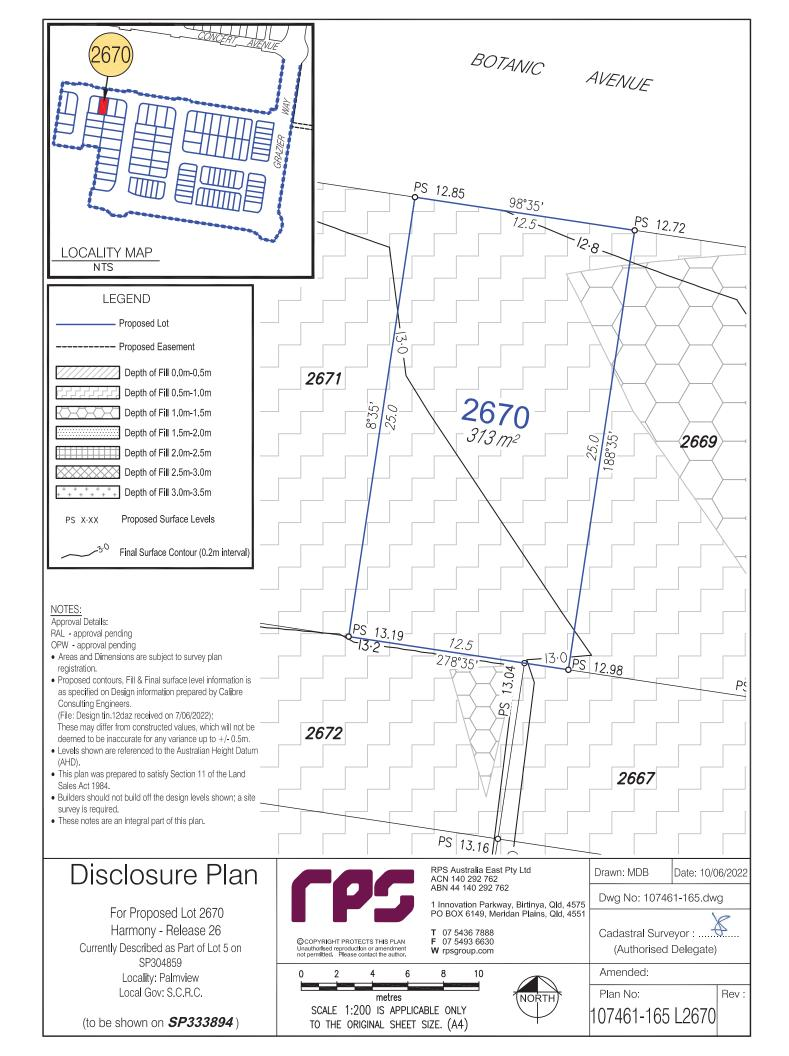


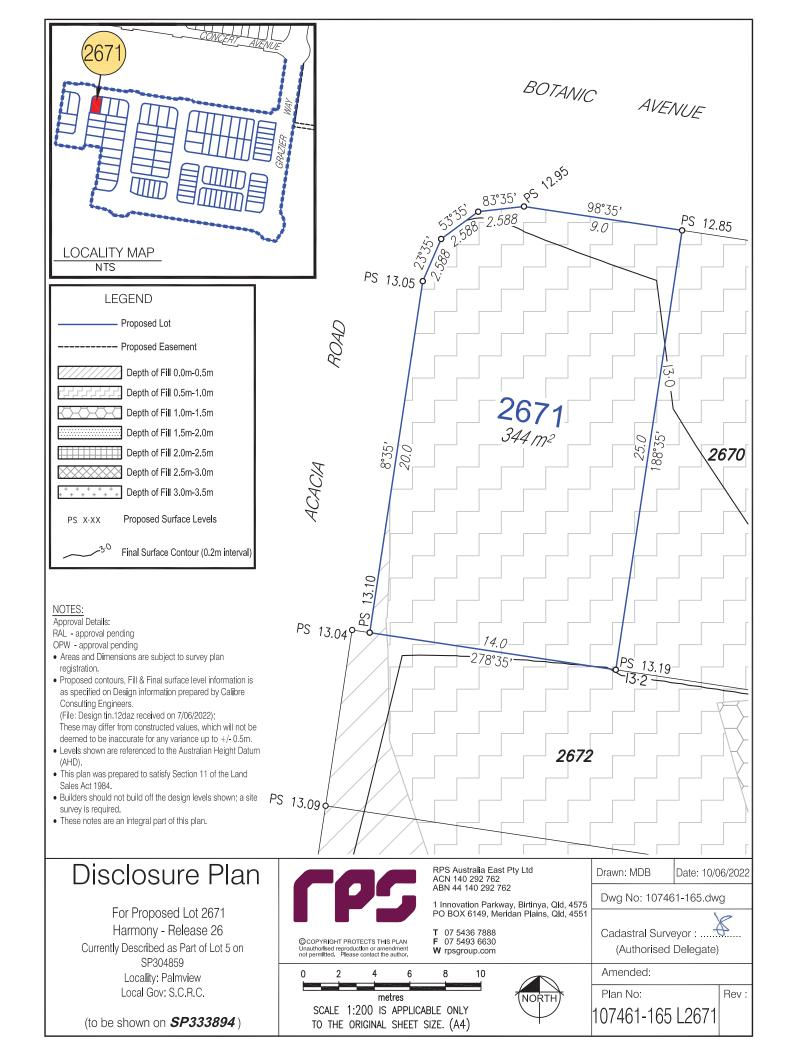


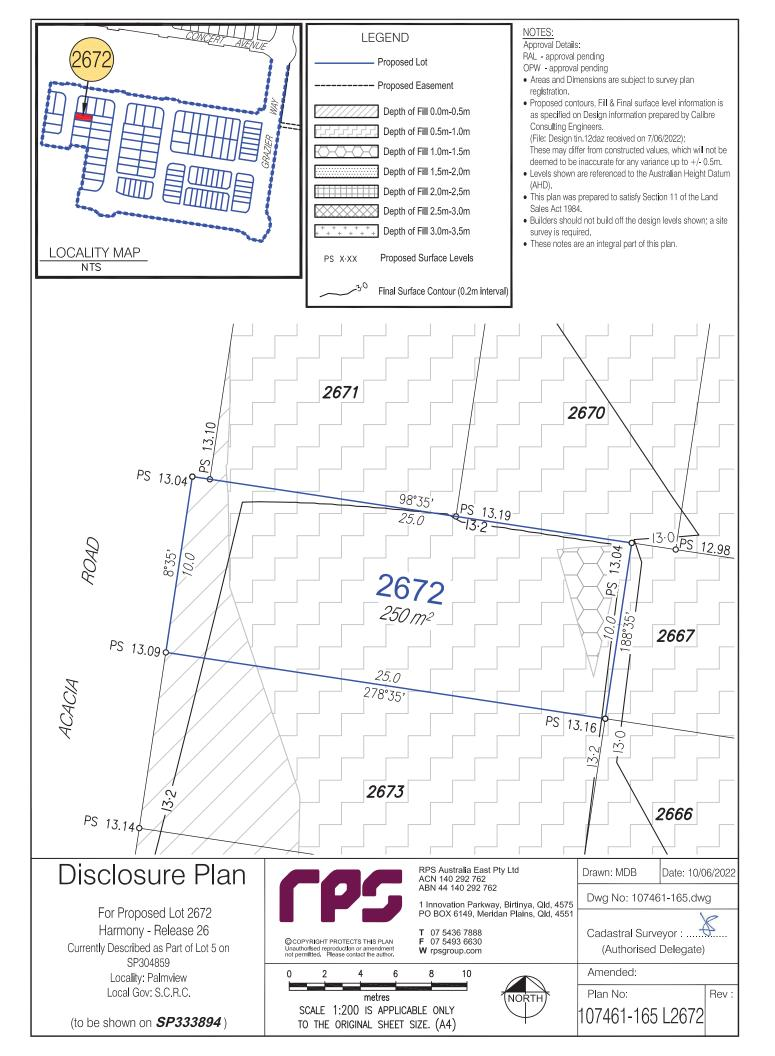


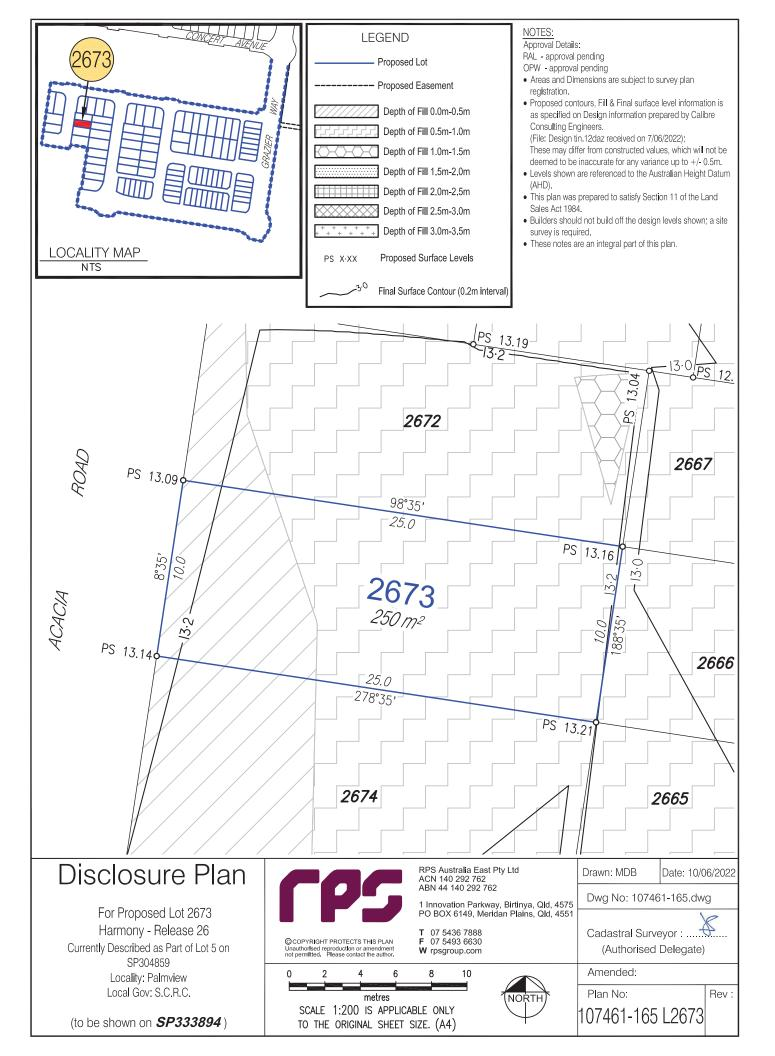


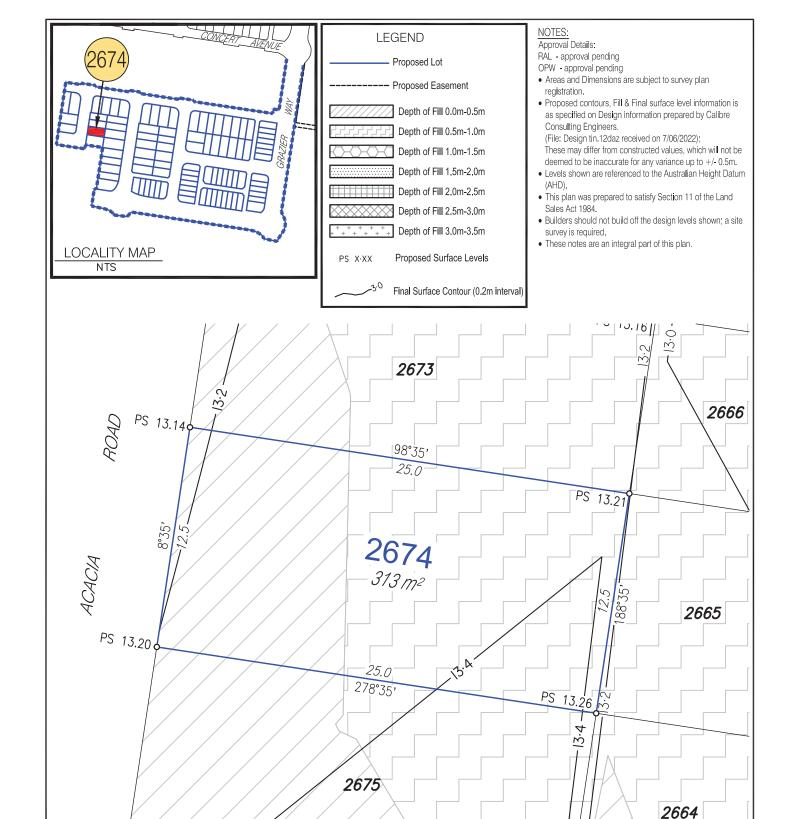












Disclosure Plan

For Proposed Lot 2674 Harmony - Release 26 Currently Described as Part of Lot 5 on SP304859 Locality: Palmview

Local Gov: S.C.R.C.

(to be shown on **SP333894**)

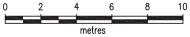


RPS Australia East Pty Ltd ACN 140 292 762 ABN 44 140 292 762

1 Innovation Parkway, Birtinya, Qld, 4575 PO BOX 6149, Meridan Plains, Qld, 4551

T 07 5436 7888 **F** 07 5493 6630

©COPYRIGHT PROTECTS THIS PLAN W rpsgroup.com Unauthorised reproduction or amendment not permitted. Please contact the author.





Drawn: MDB Date: 10/06/2022

Dwg No: 107461-165.dwg

Cadastral Surveyor:.

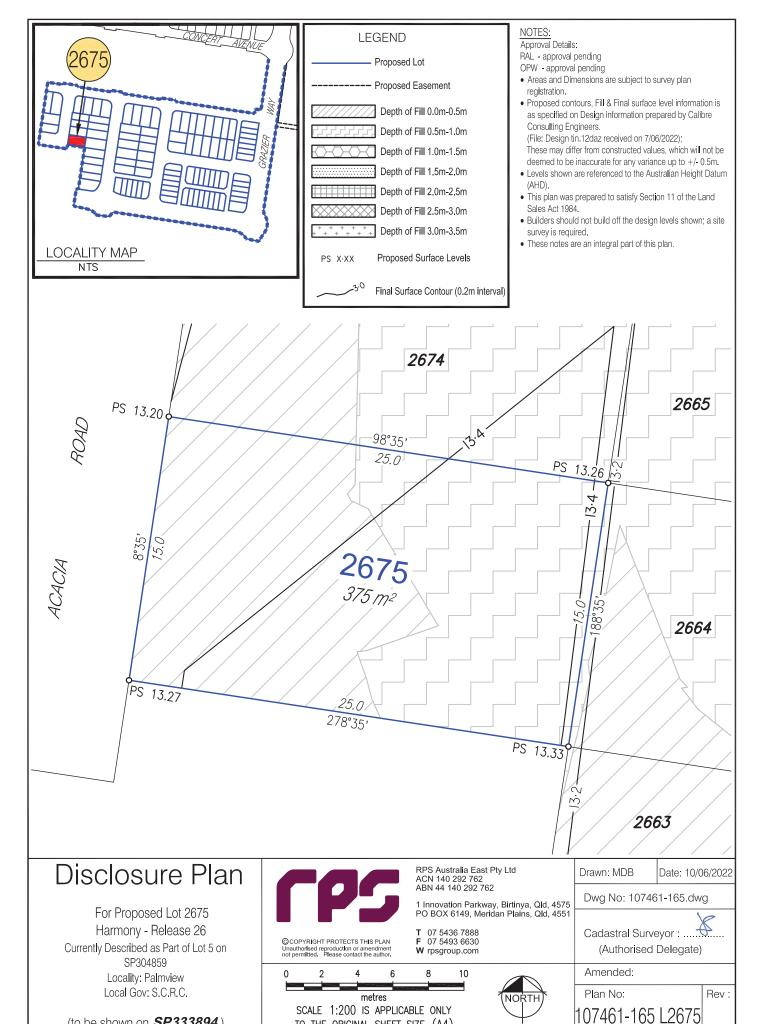
(Authorised Delegate)

Amended:

Plan No:

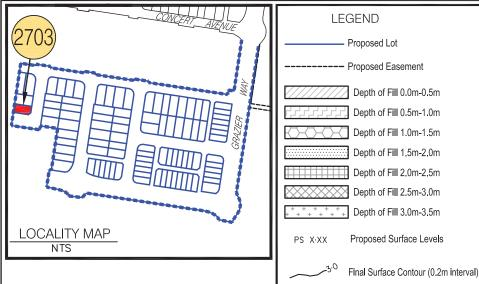
Rev: 107461-165 L2674

SCALE 1:200 IS APPLICABLE ONLY TO THE ORIGINAL SHEET SIZE. (A4)



TO THE ORIGINAL SHEET SIZE. (A4)

(to be shown on **SP333894**)



Approval Details:

RAL - approval pending

OPW - approval pending Areas and Dimensions are subject to survey plan

• Proposed contours, Fill & Final surface level information is as specified on Design information prepared by Calibre

Consulting Engineers. (File: Design tin.12daz received on 7/06/2022); These may differ from constructed values, which will not be deemed to be inaccurate for any variance up to +/- 0.5m.

- Levels shown are referenced to the Australian Height Datum
- This plan was prepared to satisfy Section 11 of the Land Sales Act 1984.
- Builders should not build off the design levels shown; a site survey is required.
- These notes are an integral part of this plan.



Disclosure Plan

For Proposed Lot 2703 Harmony - Release 26 Currently Described as Part of Lot 5 on SP304859 Locality: Palmview Local Gov: S.C.R.C.

(to be shown on **SP333894**)



RPS Australia East Pty Ltd ACN 140 292 762 ABN 44 140 292 762

1 Innovation Parkway, Birtinya, Qld, 4575 PO BOX 6149, Meridan Plains, Qld, 4551

T 07 5436 7888 **F** 07 5493 6630

©COPYRIGHT PROTECTS THIS PLAN Unauthorised reproduction or amendment not permitted. Please contact the author. W rpsgroup.com

Cadastral Surveyor:.. (Authorised Delegate)

Dwg No: 107461-165.dwg

Date: 10/06/2022


Rev:

Amended:

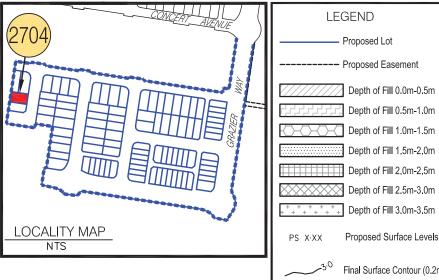
Drawn: MDB

Plan No:

107461-165 L2703



TO THE ORIGINAL SHEET SIZE. (A4)



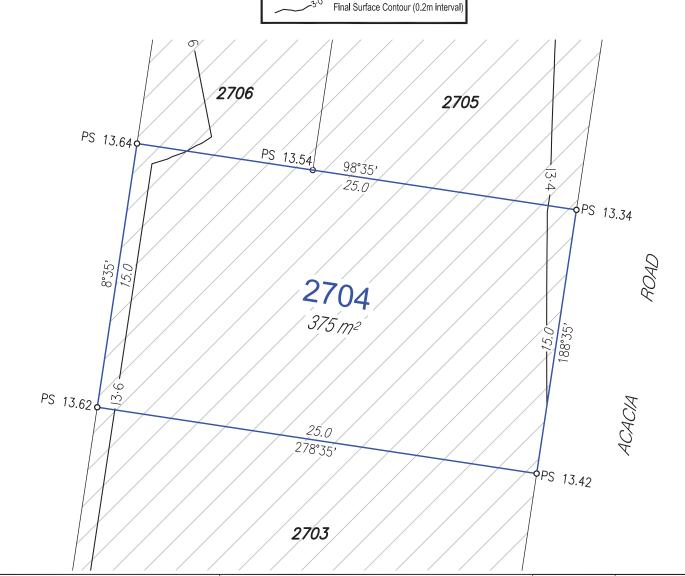
Approval Details:

RAL - approval pending OPW - approval pending

- Areas and Dimensions are subject to survey plan
- Proposed contours, Fill & Final surface level information is as specified on Design information prepared by Calibre Consulting Engineers.

(File: Design tin.12daz received on 7/06/2022); These may differ from constructed values, which will not be deemed to be inaccurate for any variance up to +/- 0.5m.

- Levels shown are referenced to the Australian Height Datum
- This plan was prepared to satisfy Section 11 of the Land Sales Act 1984.
- Builders should not build off the design levels shown; a site survey is required.
- These notes are an integral part of this plan.



Disclosure Plan

For Proposed Lot 2704 Harmony - Release 26 Currently Described as Part of Lot 5 on SP304859 Locality: Palmview Local Gov: S.C.R.C.

(to be shown on **SP333894**)



RPS Australia East Pty Ltd ACN 140 292 762 ABN 44 140 292 762

1 Innovation Parkway, Birtinya, Qld, 4575 PO BOX 6149, Meridan Plains, Qld, 4551

T 07 5436 7888 **F** 07 5493 6630

W rpsgroup.com

Drawn: MDB Date: 10/06/2022

Dwg No: 107461-165.dwg

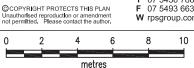
Cadastral Surveyor:.. (Authorised Delegate)

Amended:

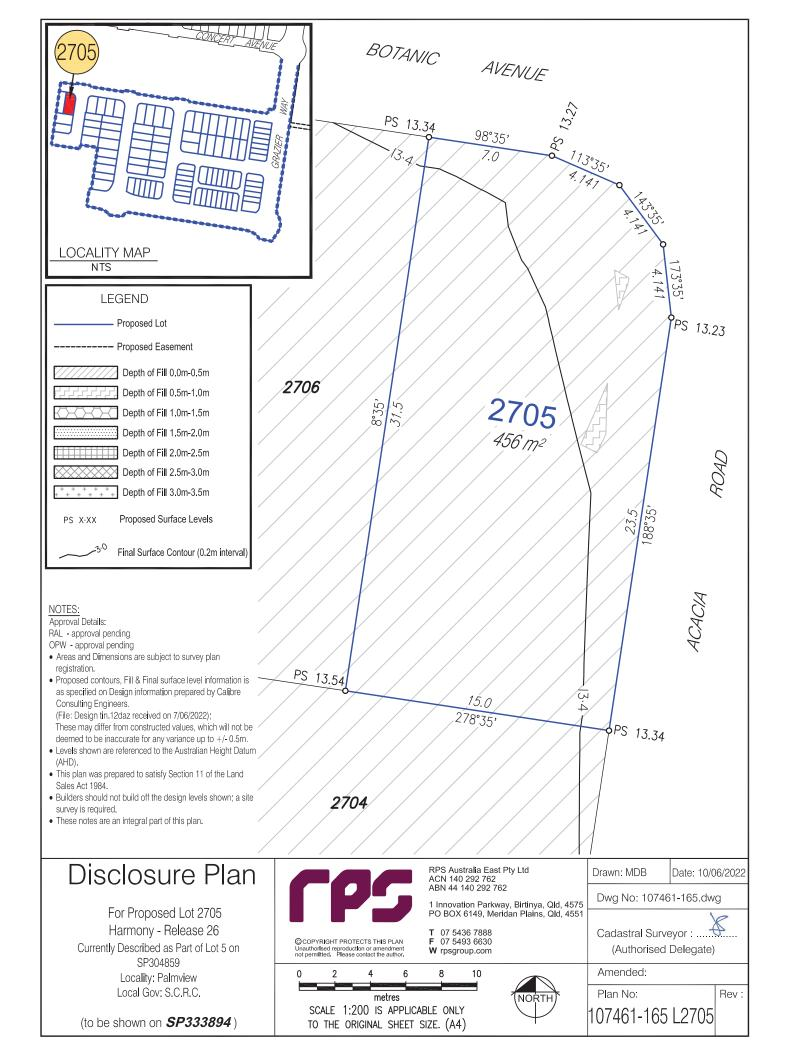
Plan No:

Rev:

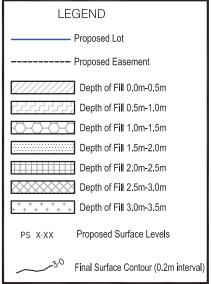
107461-165 L2704



SCALE 1:200 IS APPLICABLE ONLY TO THE ORIGINAL SHEET SIZE. (A4)







Approval Details:

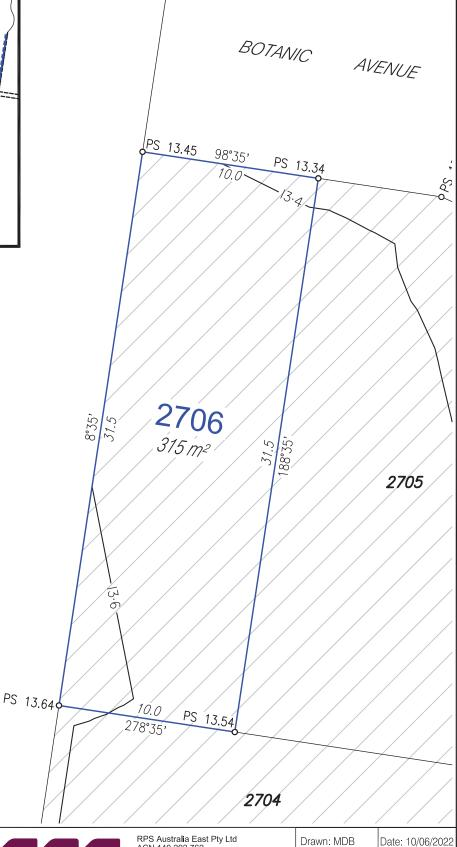
RAL - approval pending

OPW - approval pending

- · Areas and Dimensions are subject to survey plan
- Proposed contours, Fill & Final surface level information is as specified on Design information prepared by Calibre Consulting Engineers.

(File: Design tin.12daz received on 7/06/2022); These may differ from constructed values, which will not be deemed to be inaccurate for any variance up to +/- 0.5m.

- Levels shown are referenced to the Australian Height Datum (AHD).
- This plan was prepared to satisfy Section 11 of the Land Sales Act 1984.
- Builders should not build off the design levels shown; a site survey is required.
- These notes are an integral part of this plan.



Disclosure Plan

For Proposed Lot 2706 Harmony - Release 26 Currently Described as Part of Lot 5 on SP304859 Locality: Palmview

Local Gov: S.C.R.C.

(to be shown on **SP333894**)



©COPYRIGHT PROTECTS THIS PLAN Unauthorised reproduction or amendment not permitted. Please contact the author.

RPS Australia East Pty Ltd ACN 140 292 762 ABN 44 140 292 762

1 Innovation Parkway, Birtinya, Qld, 4575 PO BOX 6149, Meridan Plains, Qld, 4551

T 07 5436 7888 **F** 07 5493 6630

W rpsgroup.com

Cadastral Surveyor:. (Authorised Delegate)

Dwg No: 107461-165.dwg

10 metres SCALE 1:200 IS APPLICABLE ONLY

TO THE ORIGINAL SHEET SIZE. (A4)

Amended:

Plan No: 107461-165 L2706

Rev: